

HISTORIC BRIDGE #01984
US HIGHWAY 62
LAWRENCE COUNTY
PARKER PONY TRUSS

CROSSES - SPRING RIVER

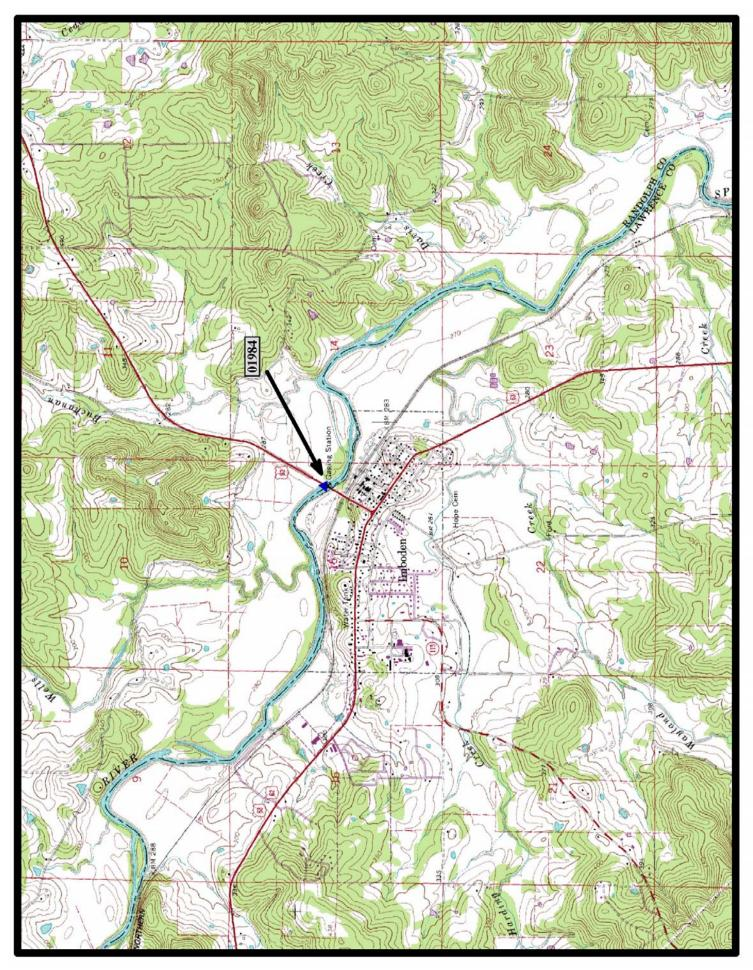
DATE OF CONSTRUCTION – 1937


BUILDER - C. F. LYTLE COMPANY, SIOUX CITY, IO

HISTORIC BRIDGE INVENTORY DATE - 1987 SHPO NUMBER – LW0041

HAER NUMBER - AR-26

DATE LISTED ON NATIONAL REGISTER - 4/9/1990 LAT./LONG. 36:12:20.51, -91:10:19.77





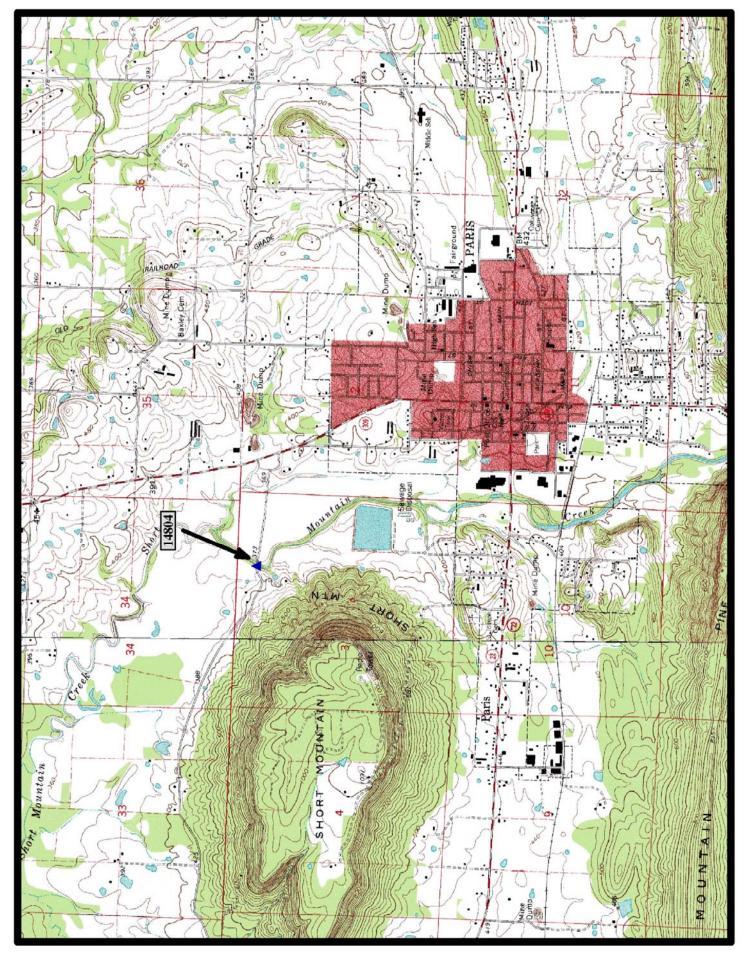
HISTORIC BRIDGE #14804
COUNTY ROAD 64
LOGAN COUNTY
PARKER PONY TRUSS

CROSSES - SHORT MOUNTAIN CREEK
DATE OF CONSTRUCTION – 1928

BUILDER - VIRGINIA BRIDGE & IRON COMPANY OF TENN., ROANOKE, VA

HISTORIC BRIDGE INVENTORY DATE - 2005 SHPO NUMBER - LO0107 HAER NUMBER -

DATE LISTED ON NATIONAL REGISTER - 9/24/2004 LAT./LONG. 35:18:34.83, -93:44:37.62





HISTORIC BRIDGE #18802 COUNTY ROAD 1194 WASHINGTON COUNTY

PARKER PONY TRUSS

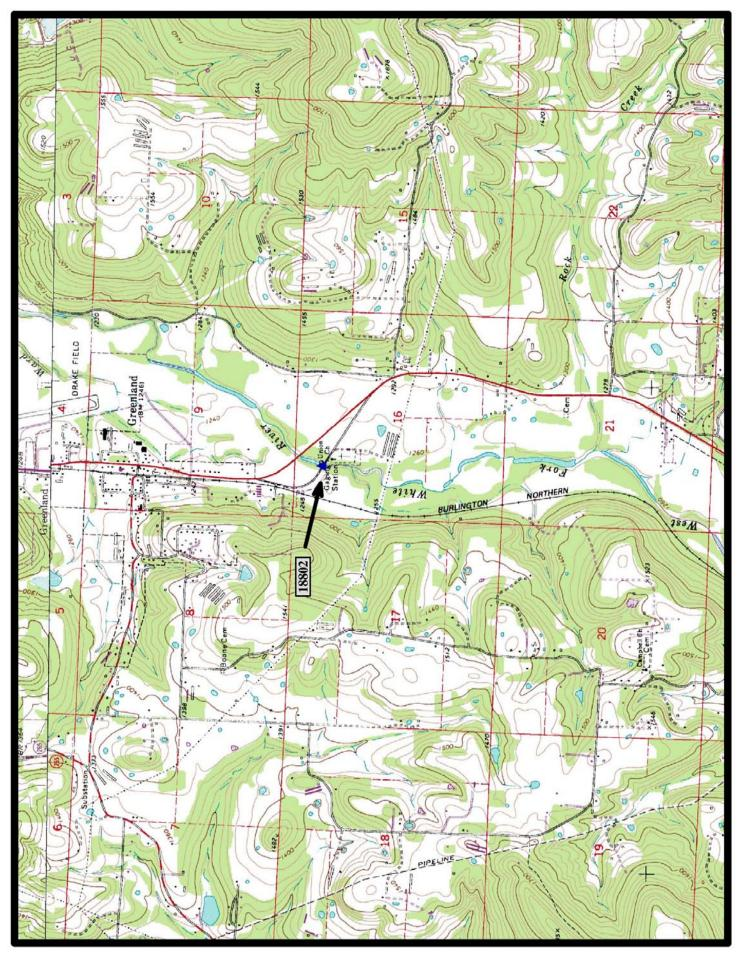
CROSSES - WEST FORK WHITE RIVER
DATE OF CONSTRUCTION – 1930

BUILDER - MAXWELL CONSTRUCTION COMPANY, COLUMBUS, KS

HISTORIC BRIDGE INVENTORY DATE - 2005 SHPO NUMBER – WA0917

HAER NUMBER -

DATE LISTED ON NATIONAL REGISTER - LAT./LONG. 35:58:52.66, -94:10:26.37



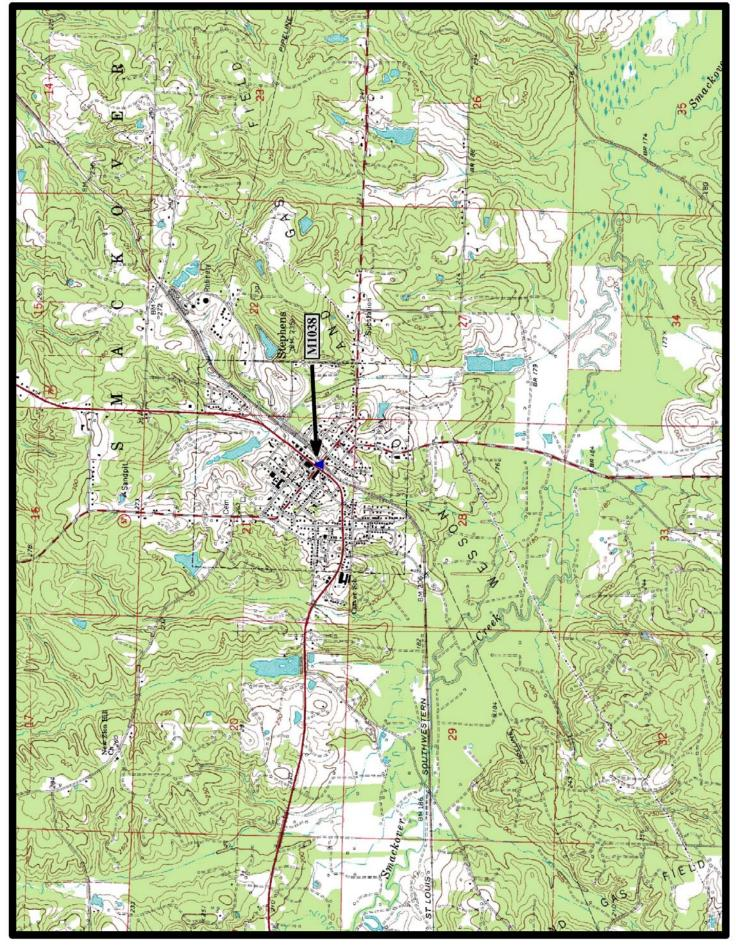
North



HISTORIC BRIDGE #M1038
BYPASSED SEGMENT OF STATE HIGHWAY 57
OUACHITA COUNTY
PARKER PONY TRUSS

HISTORIC BRIDGE INVENTORY DATE - 2005
DATE OF CONSTRUCTION - 1923
BUILDER - UNKNOWN
SHPO NUMBER - OU0181
HAER NUMBER -

DATE LISTED ON NATIONAL REGISTER - 9/28/2005 LAT./LONG. 33:24:39.59, -93:04:10.08





HISTORIC BRIDGE #M1989 STATE HIGHWAY 140 MISSISSIPPI COUNTY PARKER PONY TRUSS

CROSSES - LEFT HAND CHUTE

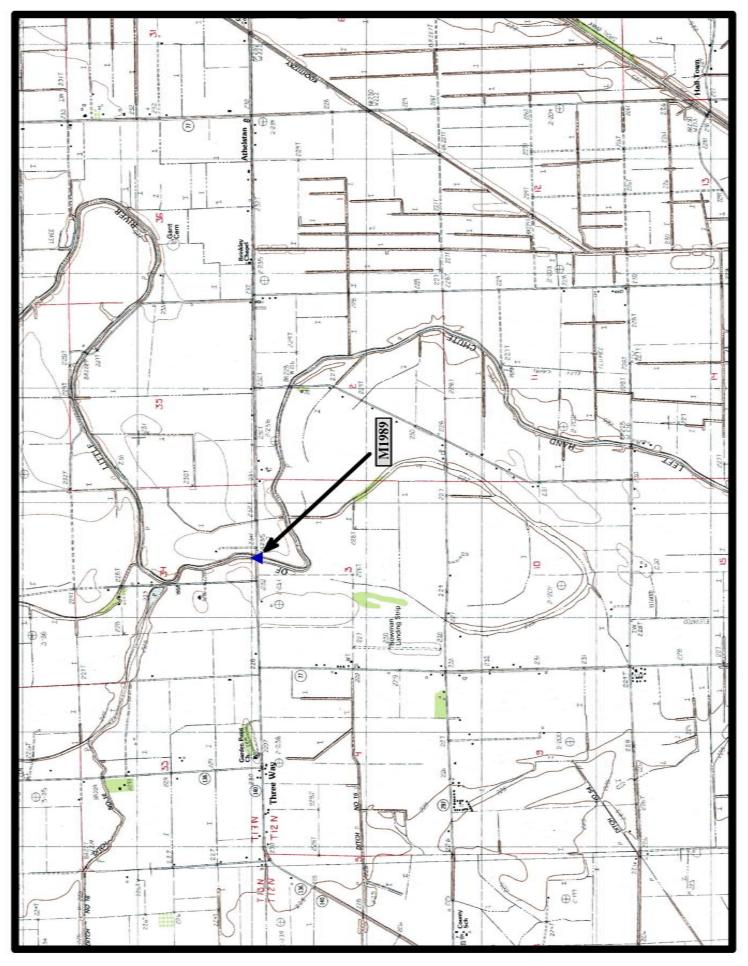
DATE OF CONSTRUCTION – 1958

BUILDER - D & W BRIDGE COMPANY INC., NORTH LITTLE ROCK, AR

HISTORIC BRIDGE INVENTORY DATE - 2005 SHPO NUMBER – MS0261

HAER NUMBER -

DATE LISTED ON NATIONAL REGISTER - LAT./LONG. 35:41:57.72, -90:13:12.70





HISTORIC BRIDGE #M2407 STATE HIGHWAY 226 CRAIGHEAD COUNTY PARKER PONY TRUSS

CROSSES—BAYOU DEVIEW

HISTORIC BRIDGE INVENTORY DATE - 2010 DATE OF CONSTRUCTION – 1928

BUILDER - BUNNELL & MACK, PARAGOULD, AR

SHPO NUMBER - CG0086

HAER NUMBER -

DATE LISTED ON NATIONAL REGISTER - LAT./LONG. 35:47:35.17, -90:50:22.59

